



Implemented by



Kyrgyzstan

- State Committee on ITC
- Cadastral Department

Tajikistan

- Committee for Emergency Situations and Civil Defense
- FAZO

Volume: Euro 4 million

Duration: 07/2019 – 03/2022

Commissioned by: BMZ (DKTI)



Context

- Impacts of Climate Change in Central Asia
 - Glacier and water resources
 - Drying up of springs
 - Desertification
 - Weather anomalies and natural hazards
 - Welfare of rural people
- The German Climate and Technology Initiative (DKTI) propagates the application of modern technology for climate change adaptation
- BMZ commissioned a DKTI funded project to GIZ for implementation in Tajikistan and Kyrgyzstan

Kyrgyzstan

- State Committee on ITC
- Cadastral Department


Tajikistan

- Committee for Emergency Situations and Civil Defense
- FAZO

Volume: Euro 4 million

Duration: 07/2019 - 03/2022

Commissioned by: BMZ (DKTI)



Objectives

- Government agencies have improved capacities for enhancing the climate change adaptability of the vulnerable rural population
 - Remote sensing technology and image processing
 - Climate modelling
 - Geographical Information Systems
 - Spatial data management
- Promotion of evidence-based and data driven planning of climate change adaptation measures
- Create a legal framework for Geodata sharing including guidelines, standards and rules (National Spatial Data Infrastructure, NSDI)
- Modernize digital data management
- Identification of adaptation measures at local level using spatial information and showcasing their realization

Kyrgyzstan

- State Committee on ITC
- Cadastral Department


Tajikistan

- Committee for Emergency Situations and Civil Defense
- FAZO

Volume: Euro 4 million

Duration: 07/2019 – 03/2022

Commissioned by: BMZ (DKTI)



Measures

- Capacity Development to strengthen partner organisations and structures
- Technical support for partner institutions in satellite image processing
- Formation of operators for evaluation of satellite data and GIS
- Data collection and verification of image analyses in the field
- Development of database management systems and exchange platforms for Geodata
- Training of stakeholders and planning experts on regional and village level
- Support development of local adaptation plans for action
- Regular intergovernmental meetings to harmonize implementation process
- Knowledge management, dissemination of experiences and good practices

Kyrgyzstan

- State Committee on ITC
- Cadastral Department


Tajikistan

- Committee for Emergency Situations and Civil Defense
- FAZO

Volume: Euro 4 million

Duration: 07/2019 - 03/2022

Commissioned by: BMZ (DKTI)



Expected Impacts

- Standards, guidelines and agreements for usage and sharing of Geodata are available
- Digital platforms for the exchange of spatial data have been set up
- Spatial information is integrated in planning processes on national as well as on local level
- Climate change adaptation and land-use management plans are improved
- Personal and institutional capacities in governmental institutions are developed and full ownership for Geodata management is established

As a federally owned enterprise, GIZ supports the German Government in achieving its objectives in the field of international cooperation for sustainable development.

Published by:

Deutsche Gesellschaft für Internationale Zusammenarbeit (GIZ) GmbH

Registered offices Bonn and Eschborn

Technology-based Adaptation to Climate Change in Rural Areas of Tajikistan and Kyrgyzstan

2/1 N. Huyadulloev Street 734049 Dushanbe Tajikistan

M +992 93 574 4335

T +996 312 90 90 70

F +996 312 90 90 80

E klaus-peter.gross@giz.de

I www.giz.de

Author:

Dr. Peter Gross, Project Manager, Dushanbe

On behalf of

German Federal Ministry for Economic Cooperation and Development (BMZ)

Copyright of images is with Author

GIZ is responsible for the content of this publication.