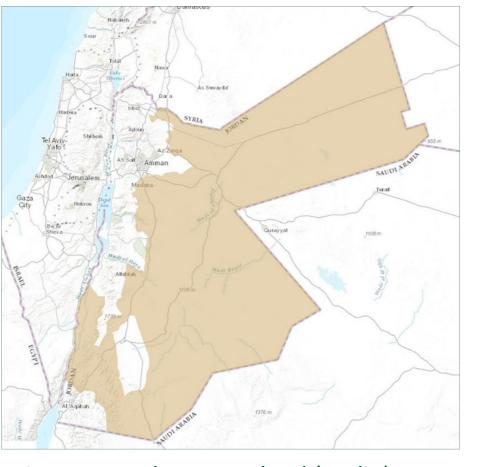
LAND DEGRADATION RISK ASSESSMENT FOR SUSTAINABLE RANGELAND RESTORATION IN JORDAN

Mira Haddad¹, Stefan Strohmeier¹, Michel Rahbeh², Sayjro Nouwakpo³, Job de Vries⁴, Osama Al-Hamdan⁵, Mark Weltz⁶

¹International Center for Agricultural Research in Dry Areas (ICARDA), Amman, Jordan; ²University of Jordan, Amman, Jordan; ³University of Nevada, Reno, NV; ⁴Universiteit Utrecht, Netherlands; ⁵Texas A&M University Kingsville, TX; ⁶Great Basin Rangeland Research Unit, Reno, NV;



Recurring droughts and severe overgrazing have led to Jordan's dry rangelands becoming increasingly prone to degradation. On top of this, barley agriculture speed up the removal of the native range vegetation increasing the landscape's vulnerability to soil erosion. As a consequence, the degradation of vegetation and soil has led to surface crusting, negatively affecting the rainwater retention and infiltration and speeding up both surface runoff and soil erosion. Recently, huge restoration campaigns have been launched to preserve the fragile Jordanian ecosystem.



Surface runoff, erosion and sediments

RHEM was used to simulate surface runoff, erosion and sediment yield for A, B and C conditions. Average annual numbers for the three main different ecosystem components are shown in the graphs. The risk approach evaluates the sustainability of the micro-WH based watershed restoration vs. baseline and degraded scenarios.

Avg-Runoff (mm/year)	

The approach compares the impact (erosion) of a 20-year return period storm considering different watershed states. Green to yellow colors indicate sediment dynamics close to the baseline conditions, whereas yellow to red colors indicate a severe erosion occurrence, significantly exceeding the sediment movement of the baseline scenario. Hence, the colors approaching red indicate a high risk of land degradation.

Figure 1. Jordan Rangeland (Badia)

A broad range of different restoration techniques already exist - many of which have been tested and adapted to Jordan's rangelands. One such attempt suitable for large scale implementation – but limited to certain areas and conditions – is mechanized micro-Water Harvesting (WH).

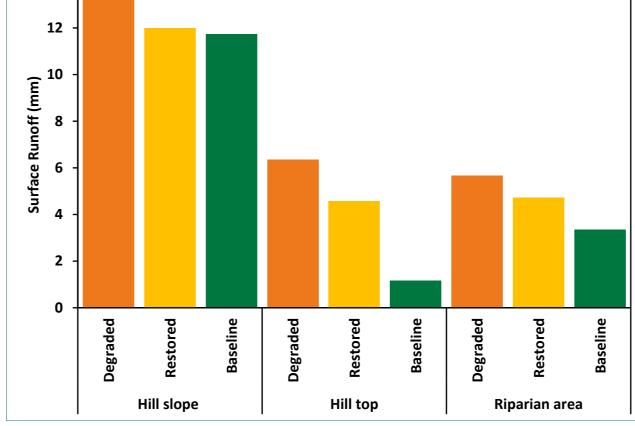
Methods & Materials

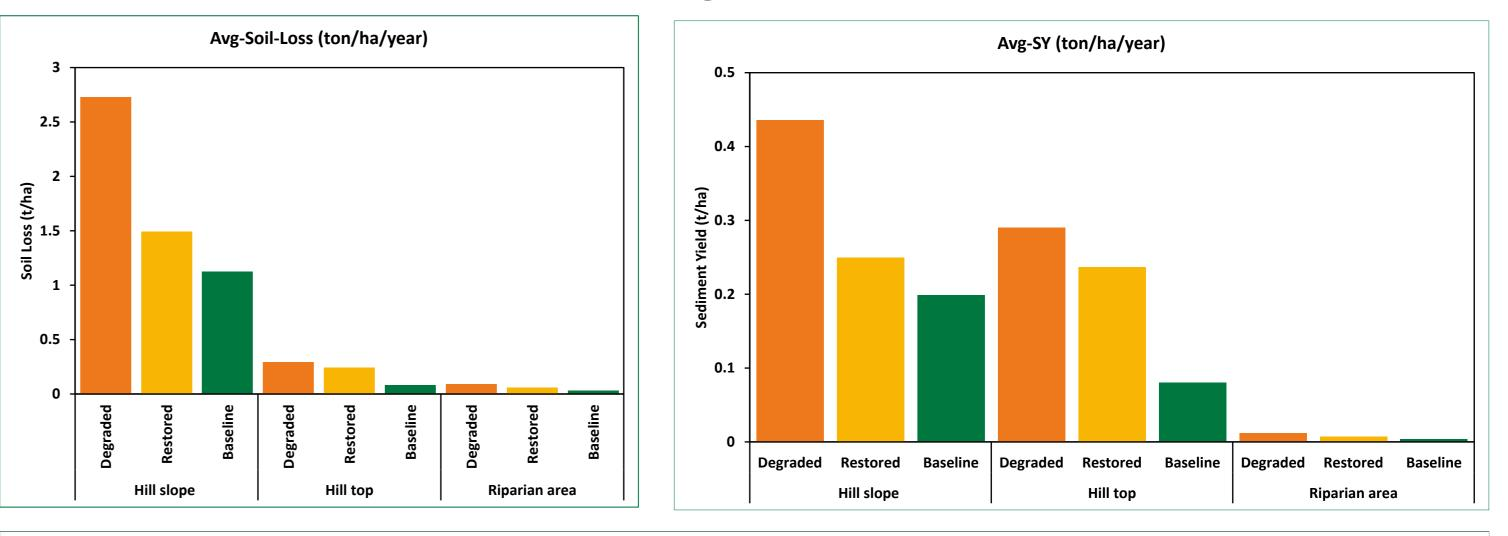
Experimental Site

Al-Majeddyeh experimental site located approximately 10 km south-east of Amman. The site hosts several soil, water and vegetation related experiments. The climate is semi-arid; average annual rainfall ranges between 100 and 150 mm occurring during the rainy season from October to May. The local soil is a silt-loam and vegetation cover is sparse; only few percentage of the rangelands are covered with shrubs, while large areas, are plowed for barley agriculture. In 2016, ICARDA restored around 43 ha large area through an US Forest Service funded project. Around 15 ha of a 29 ha large upland watershed were treated by mechanized micro











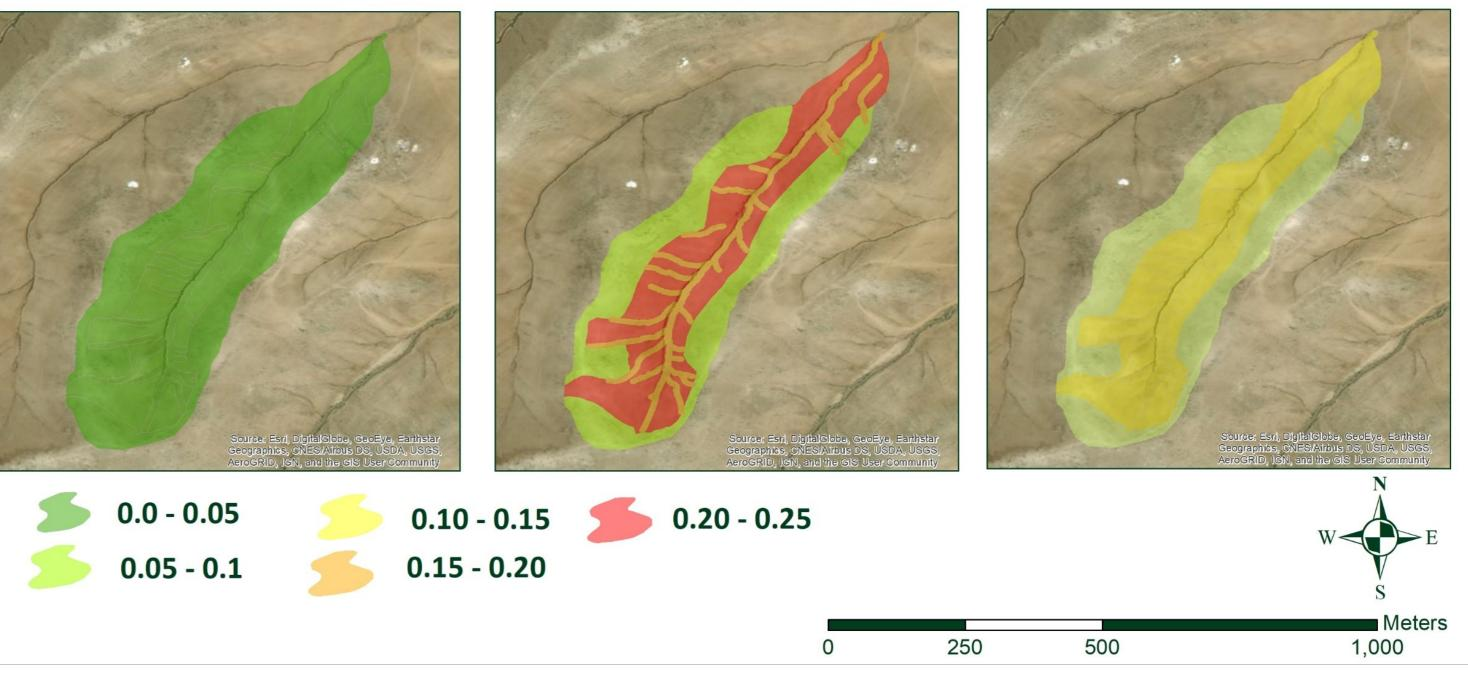
Baseline

Degraded

Restored







Water Harvesting.

Mechanized micro-Water Harvesting

Mechanized micro-WH was performed by 'Vallerani Delfino-Plow' system. The Vallerani system deep fractures the soil and creates intermitted semicircular WH structures along the contour. degraded areas. In the Badia research site, in each of the WH pits two native shrub seedlings (Atriplex and Retama) were out-planted to develop vegetation islands, which spread-out over time and eventually restore degraded areas.



Figure 3. Treated watershed

Rangeland Status Modeling

Rangeland Hydrology and Erosion Model (RHEM) was used to explore three different rangeland states' implications on water and soil fluxes. The estimated baseline (A), based on literature review and community questionnaire, the actual degraded status (B), and the micro-WH based restored equilibrium scenario (C), based on field monitoring and modeling



Figure 5. Risk assessment

Conclusion

- ✓ RHEM is capable to assess the Jordanian rangeland soil and water dynamics in space and time
- ✓ Rangeland transition modeling supports the evaluation of different scenario's trade-offs (e.g. surface runoff, erosion and sediment yield).
- \checkmark A risk approach helps to investigate sustainability of rangeland restoration: approaching baseline soil and water dynamics pattern (and magnitude) may indicate hydrological resilience – however, e.g. ecology and biodiversity need further investigation.
- ✓ Profound soil and water dynamics information can serve as a basis for rangeland ecosystem services evaluation (e.g. soil health, biodiversity, habitat quality)



10th December 2016

A. Native baseline

B. Degraded status (actual environment)

C. Potentially restored scenarios

A 300-year climate time series was generated, using Queen Alia Airport data (Amman), to simulate rainfall, runoff and erosion. The model was run for three major zones of the local rangeland ecosystem 1) the shallow soil and rocky hill top areas, 2) the hill slope areas, which were eventually treated by Vallerani plow, and 3) the riparian area, close to the gullies.

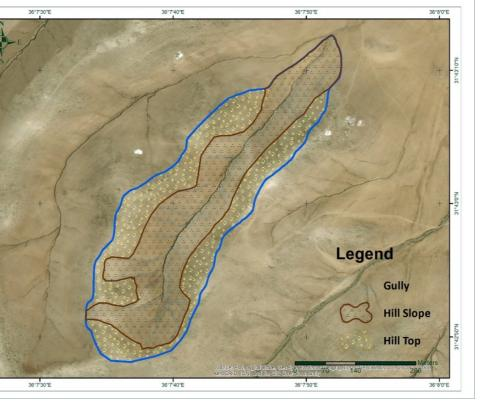


Figure 4. Overview of untreated watershed

Moreover, a risk approach was carried out evaluating the impacts of heavy rainstorms most significantly contributing to surface runoff and soil erosion. In this study a 20-year return period storm event was analyzed.

Acknowledgements

We like to thank our partners and donors for financial (and scientific) support enabling this research. Particular thanks go National Center for Agriculture Research and Extension (NCARE), US Forest Service and SEED (Sustainable Environment and Economic Development) project, as well as to AFESD (Arab Fund for Economic and Social Development), WLI (USAID Water and Livelihoods Initiative) and WLE (CGIAR Research Program on Water, Land and Ecosystems). Also we would like to thank Mr. Ali Askar and his wife Mrs. Mariam Askar for their continuous support for the Badia restoration project and their hospitality. Also thanks goes for Mrs. Sanobar Khudaybergenova for the photo of Al Azraq Wetland.

